

This drawing is the property of FPCR Environment and Design Ltd and is issued on the condition it is not reproduced, retained or disclosed to any unauthorised person, either wholly or in part without written consent of FPCR Environment and Design Ltd.

All mapping and data provided by The National Forest Company.

Charnwood Forest Boundary Standing Water Running Water

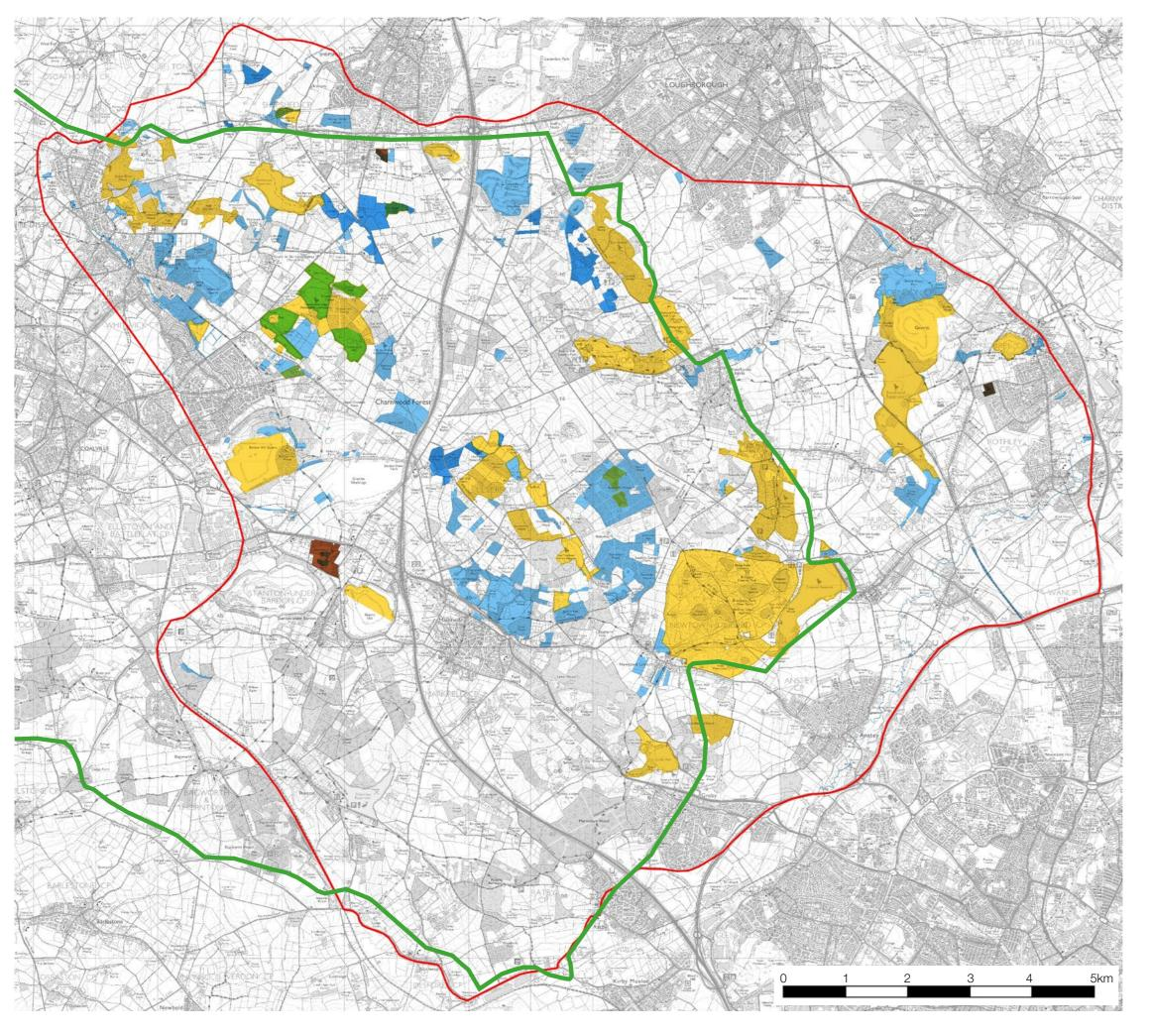
Charnwood Forest Regional Park Partnership Charnwood Forest Landscape Character Assessment

fpcr drawing title HYDROLOGY

scale NTS @ A3 Figure 8

drawn DB/MST

issue date June 2019



This drawing is the property of FPCR Environment and Design Ltd and is issued on the condition it is not reproduced, retained or disclosed to any unauthorised person, either wholly or in part without written consent of FPCR Environment and Design Ltd.

All mapping and data provided by The National Forest Company.

Charnwood Forest Boundary National Forest Boundary National Nature Reserve Sites of Special Scientific Interest (SSSI) Local Nature Reserve (LNR) Local Wildlife Site (LWS)

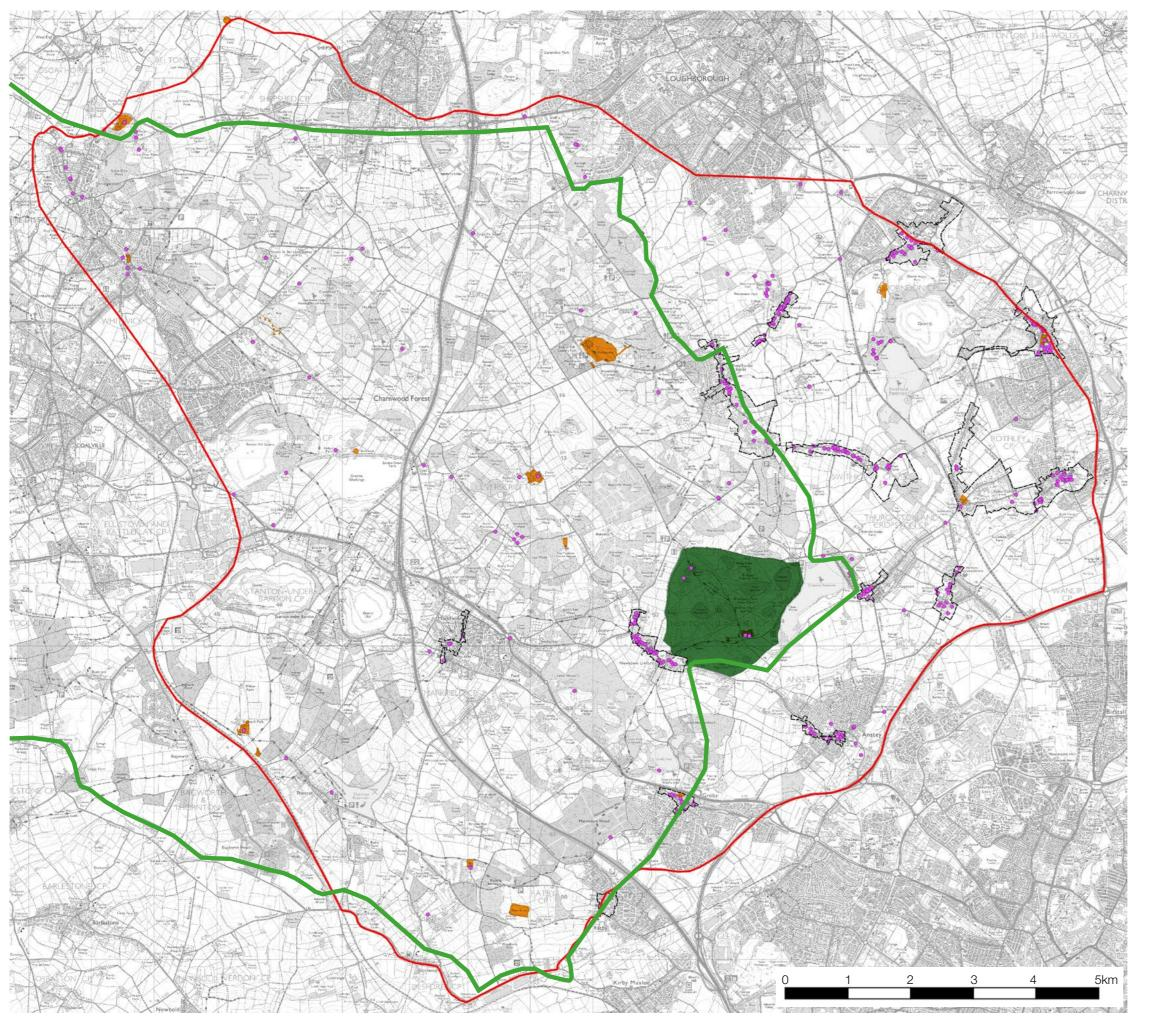
Charnwood Forest Regional Park Partnership Charnwood Forest Landscape Character Assessment

TPCT drawing title ENVIRONMENTAL DESIGNATIONS

scale NTS @ A3

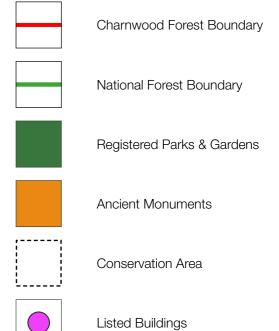
drawn DB/MST

issue date June 2019



This drawing is the property of FPCR Environment and Design Ltd and is issued on the condition it is not reproduced, retained or disclosed to any unauthorised person, either wholly or in part without written consent of FPCR Environment and Design Ltd.

All mapping and data provided by The National Forest Company.





fpcr drawing title HERITAGE DESIGNATIONS

scale NTS @ A3

drawn DB/MST

issue date June 2019

Figure 10