


This drawing is the property of FPCR Environment and Design Ltd and is issued on the condition it is not reproduced, retained or disclosed to any unauthorised person, either wholly or in part without written consent of FPCR Environment and Design Ltd.

All mapping and data provided by The National Forest Company.



Charnwood Forest Boundary

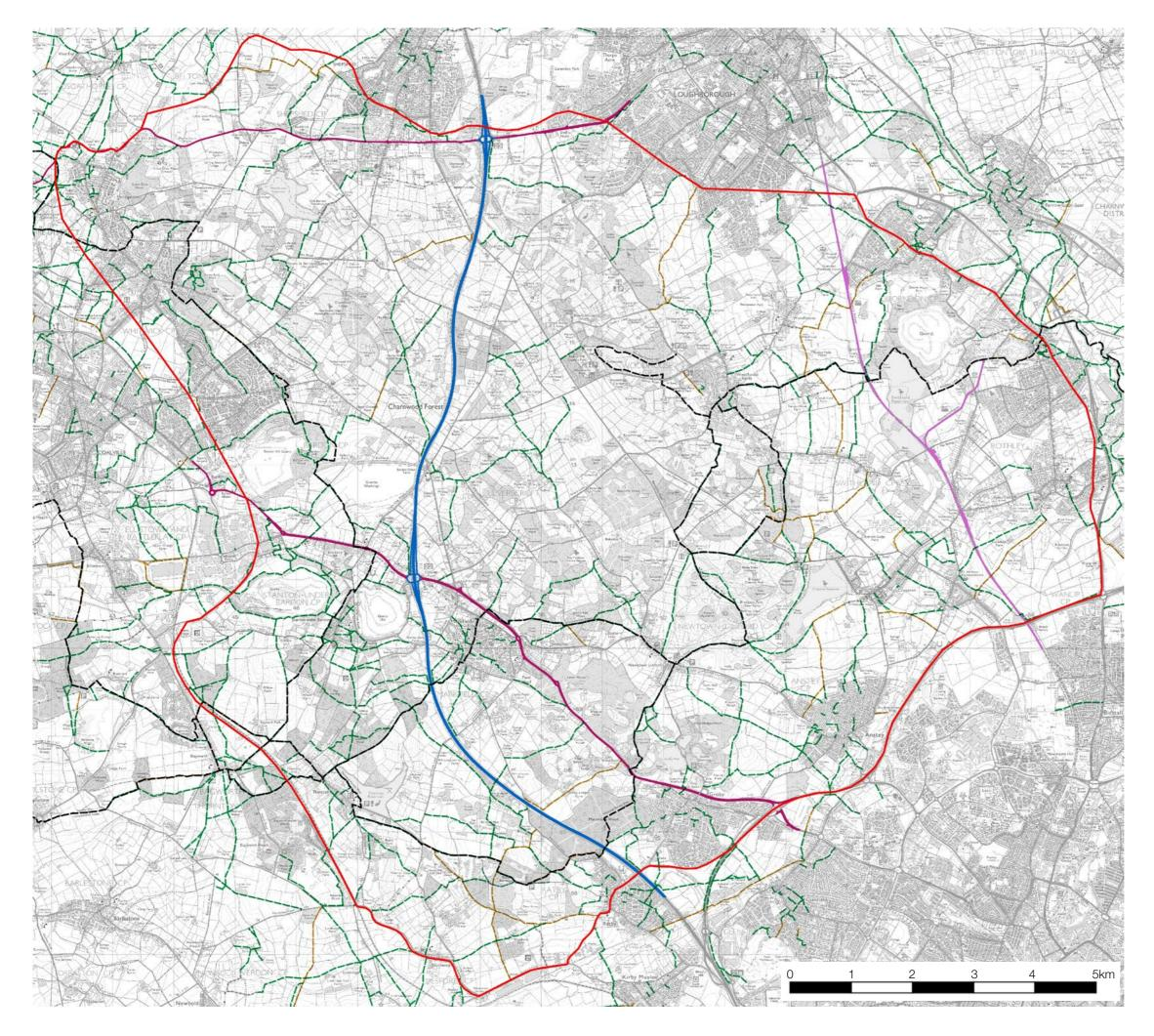
Settlements





issue date June 2019

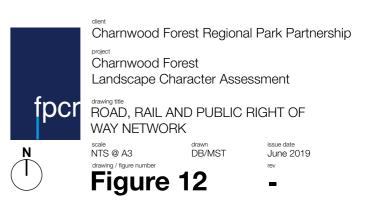
LANDSCAPE CHARACTER ASSESSMENT Charnwood Forest 199

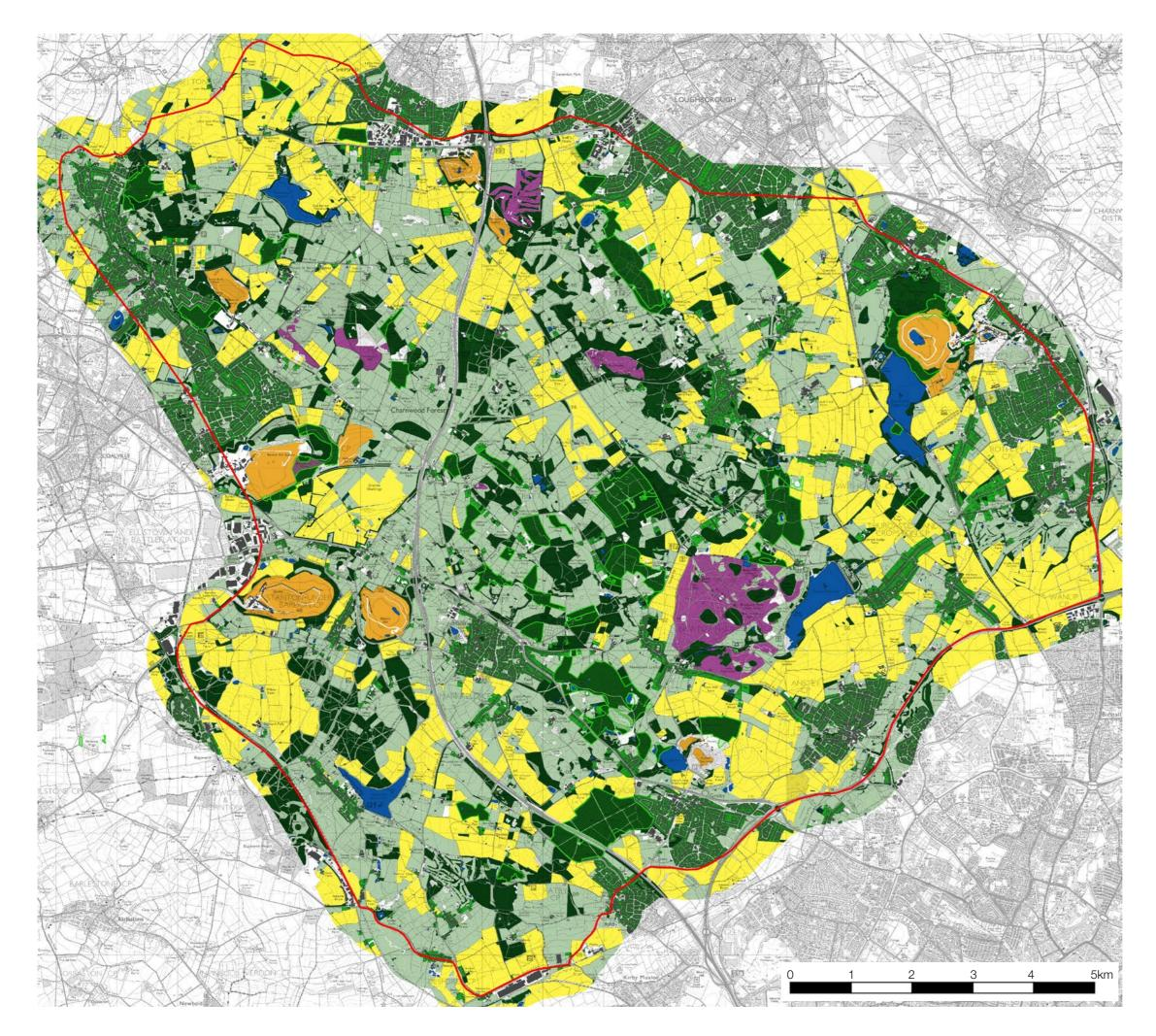


This drawing is the property of FPCR Environment and Design Ltd and is issued on the condition it is not reproduced, retained or disclosed to any unauthorised person, either wholly or in part without written consent of FPCR Environment and Design Ltd.

All mapping and data provided by The National Forest Company.

Charnwood Forest Boundary
Great Central Railway
M1
A Road
 National Trail
 Public Right of Way
 Bridleway

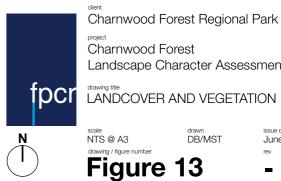




This drawing is the property of FPCR Environment and Design Ltd and is issued on the condition it is not reproduced, retained or disclosed to any unauthorised person, either wholly or in part without written consent of FPCR Environment and Design Ltd.

All mapping and data provided by The National Forest Company.

Charnwood Forest Boundary
Built Up Areas
Arable
Grassland
Gardens
Heathland
Quarry
Standing Water
Woodland
Ancient Woodland



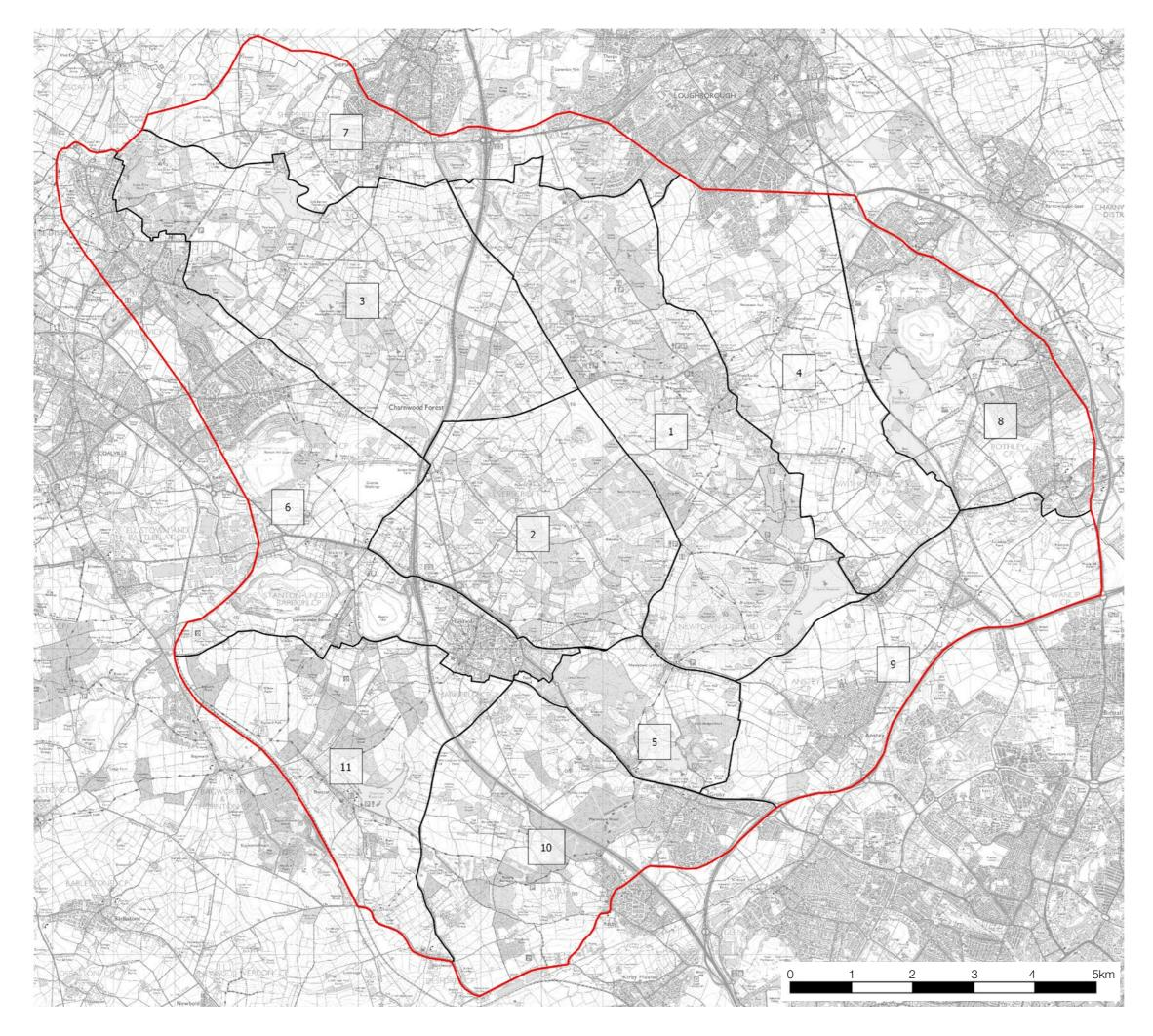
project

Charnwood Forest Regional Park Partnership

Charnwood Forest Landscape Character Assessment

drawn DB/MST

^{scale} NTS @ A3 Figure 13 issue date June 2019



This drawing is the property of FPCR Environment and Design Ltd and is issued on the condition it is not reproduced, retained or disclosed to any unauthorised person, either wholly or in part without written consent of FPCR Environment and Design Ltd.

All mapping and data provided by The National Forest Company.



Charnwood Forest Boundary



Landscape Character Areas

Area 1: Bradgate, Beacon Hill and Outwoods Heathland and Forest

- Area 2: Ulverscroft Wooded Valley
- Area 3: Charley Heath and Pasture
- Area 4: Swithland/Woodhouse Farmland
- Area 5: Groby Estate Woodland

Area 6: Thringstone/Markfield Quarries and Settlement

Area 7: Loughborough/Shepshed Mixed Farmland

Area 8: Quorn/Mountsorrel/Rothley Settlements, Quarries and Farmland

Area 9: Rothley Brook Lowland Farmland

Area 10: Groby/Ratby Wooded Farmland

Area 11: Thornton Plantation Farmlands



Charnwood Forest Regional Park Partnership

Charnwood Forest Landscape Character Assessment

fpcr drawing tile LANDSCAPE CHARACTER AREAS



drawn DB/MST

issue date June 2019